Hampshire Water Transfer and Water Recycling Project



Book of Maps

Public consultation 2022





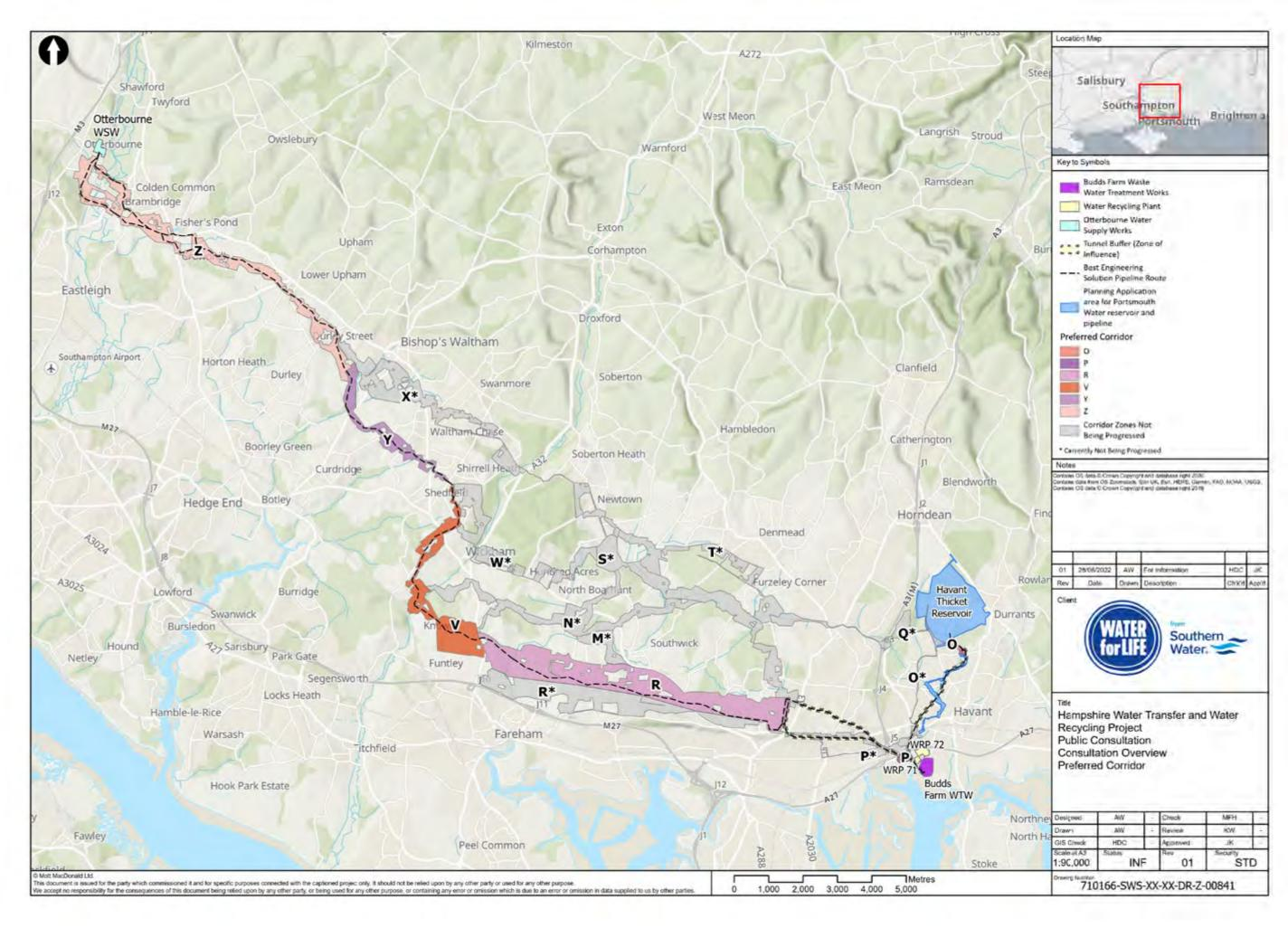
Contents

	Page
Preferred corridor	5
All corridor sections	9
Environmental designations	13
Corridor section O	
Corridor section P	14, 16
Corridor section R	14, 17, 18, 19 , 20
Corridor section V	14, 20, 21, 22
Corridor section Y	14, 22, 23
Corridor section Z	
Corridor section Q	
Corridor section S	
Corridor section T	
Corridor section M	
Corridor section N	
Corridor section W	
Corridor section X	14, 22, 23, 28, 29, 30
Hydrology and Hydrogeology	33
Corridor section O	34, 35
Corridor section P	
Corridor section R	
Corridor section V	
Corridor section Y	
Corridor section Z	
Corridor section Q	
Corridor section S	
Corridor section T	
Corridor section W	
Corridor section X	
Above ground plant	
Corridor section O	
Corridor section P	
Corridor section R	
Corridor section V	40, 42, 43
Corridor section Y	40, 42, 43
Corridor section Z	
Corridor section Q	
Corridor section S	
Corridor section T	
Corridor section M	
Corridor section N	
Corridor section W	40, 41, 42, 43

Preferred corridor



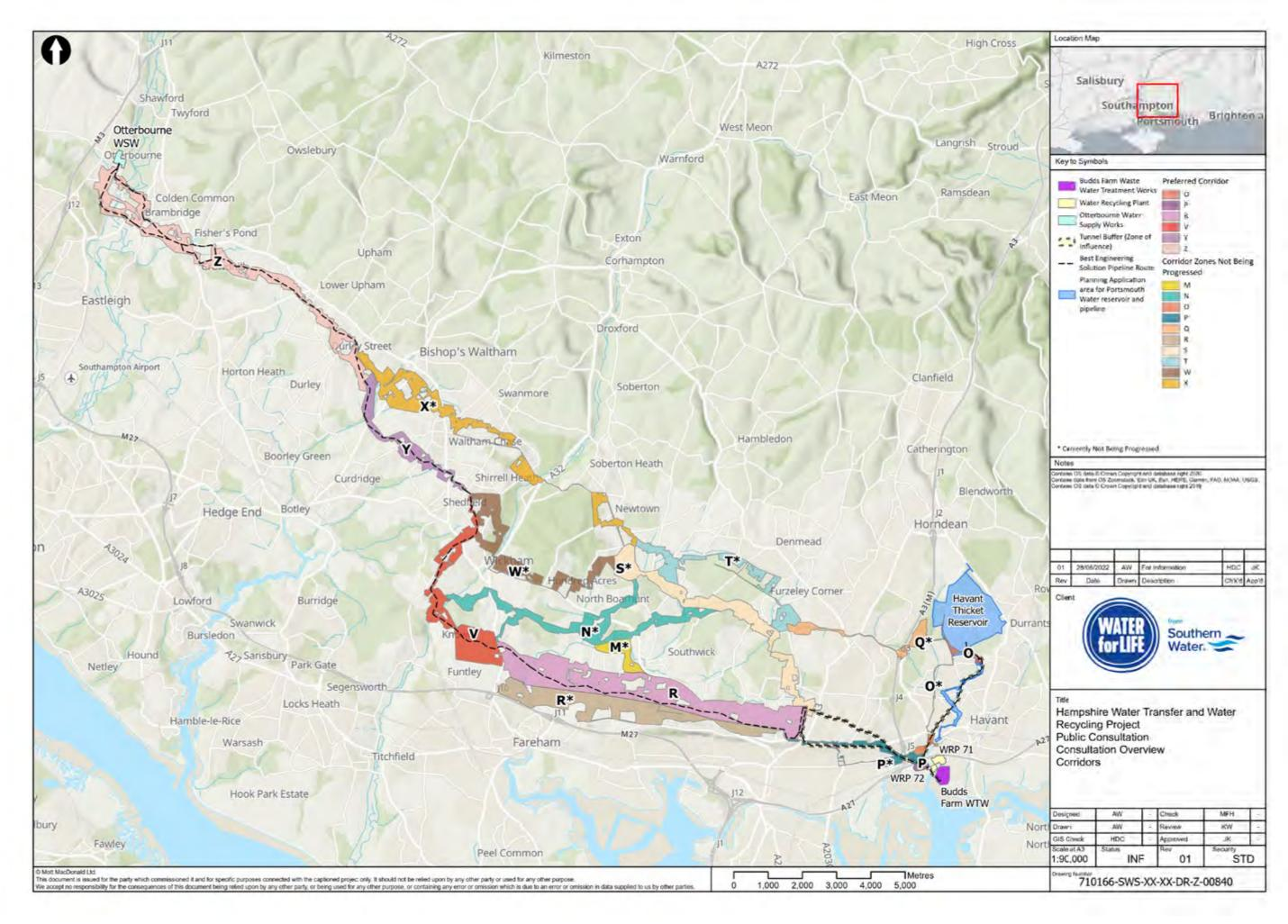




All corridor sections



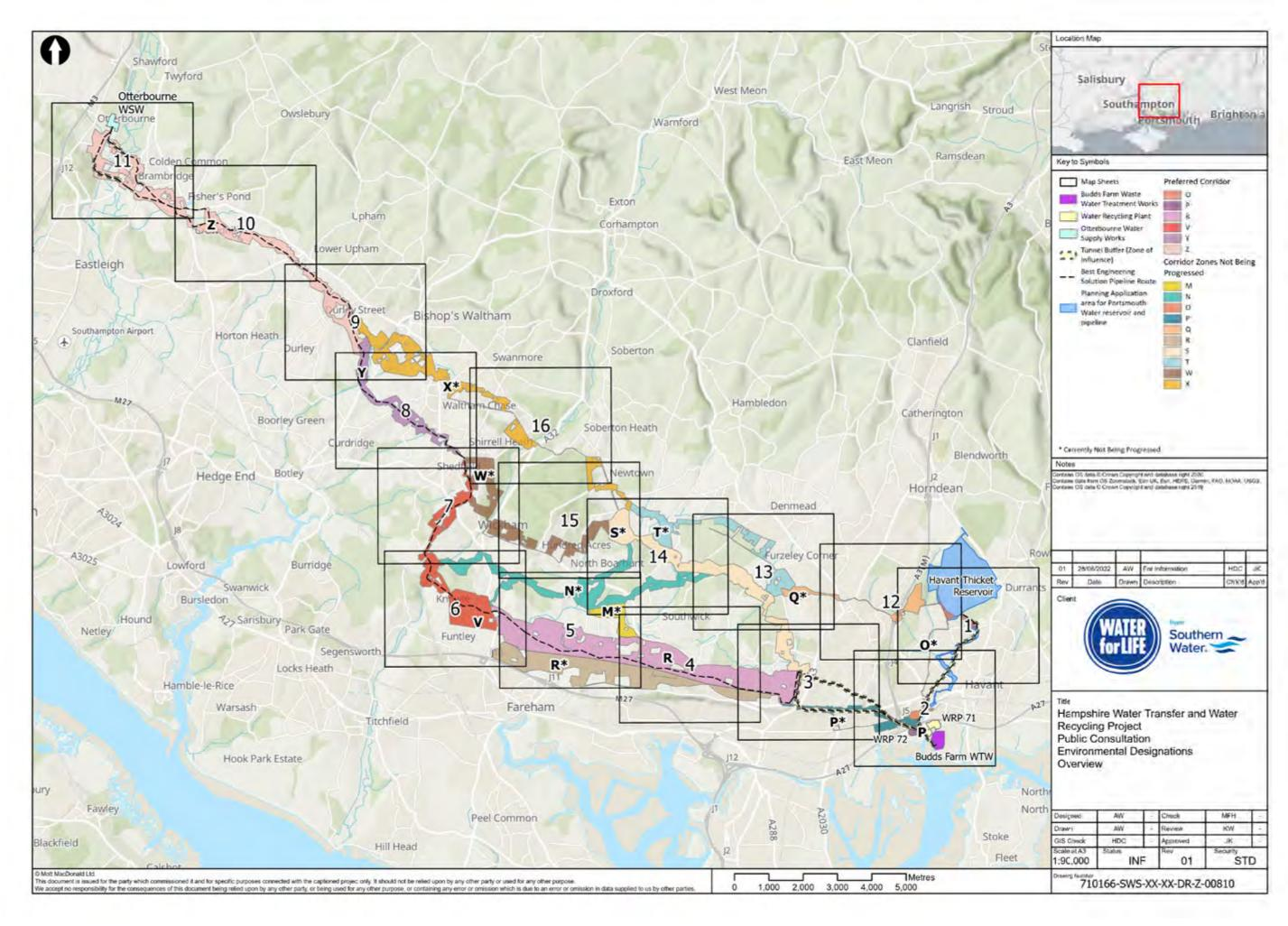


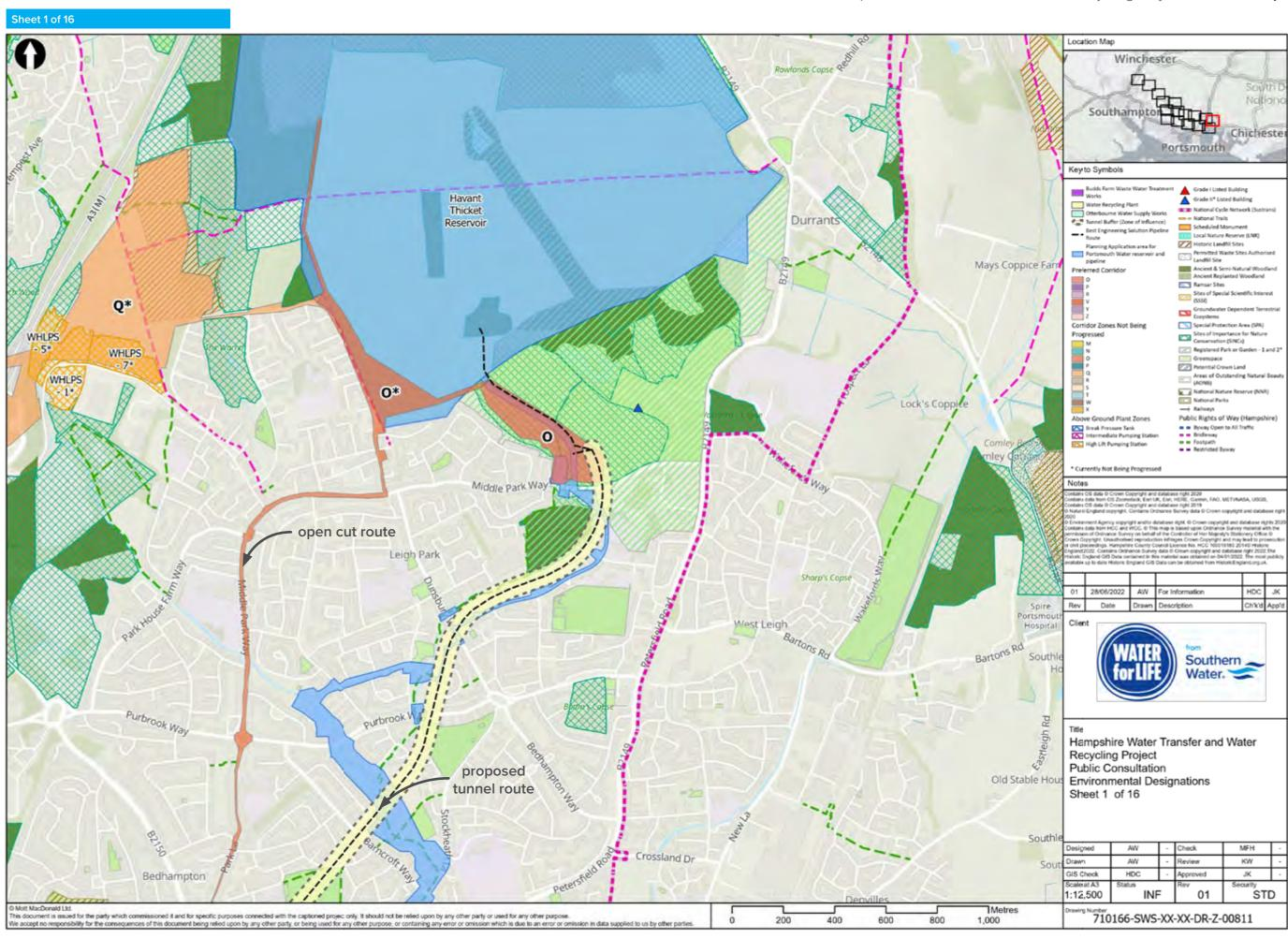


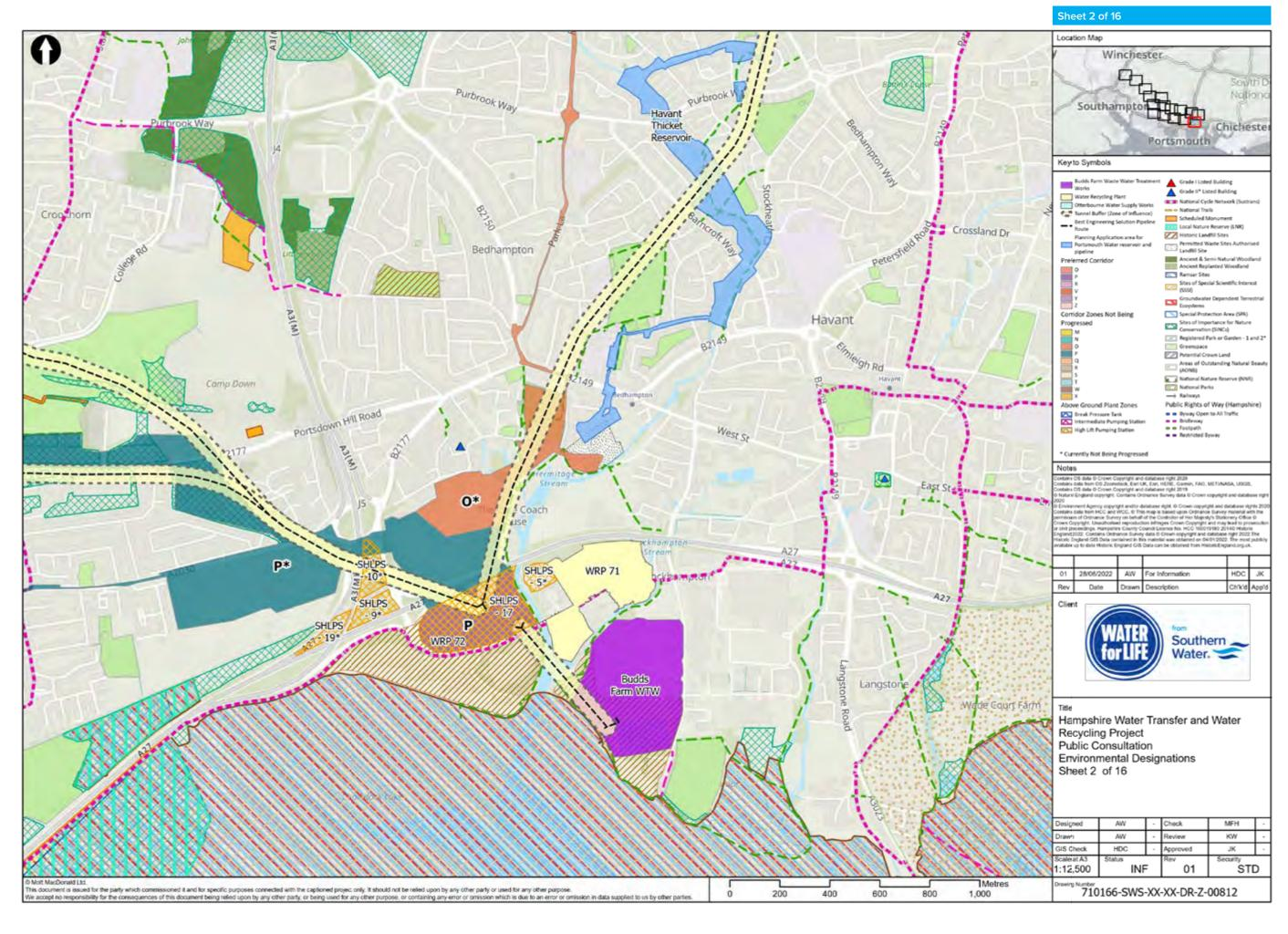
Environmental designations

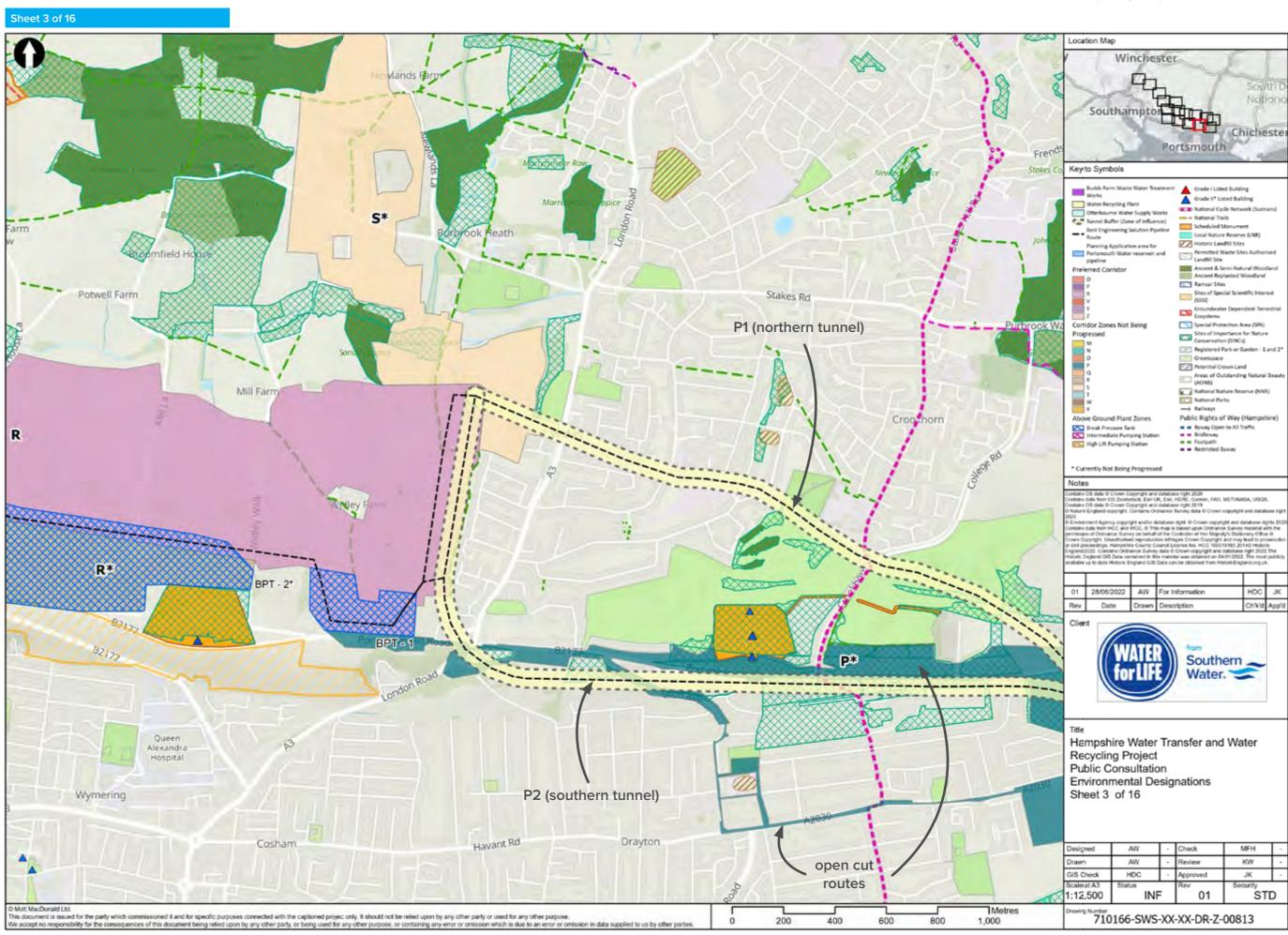


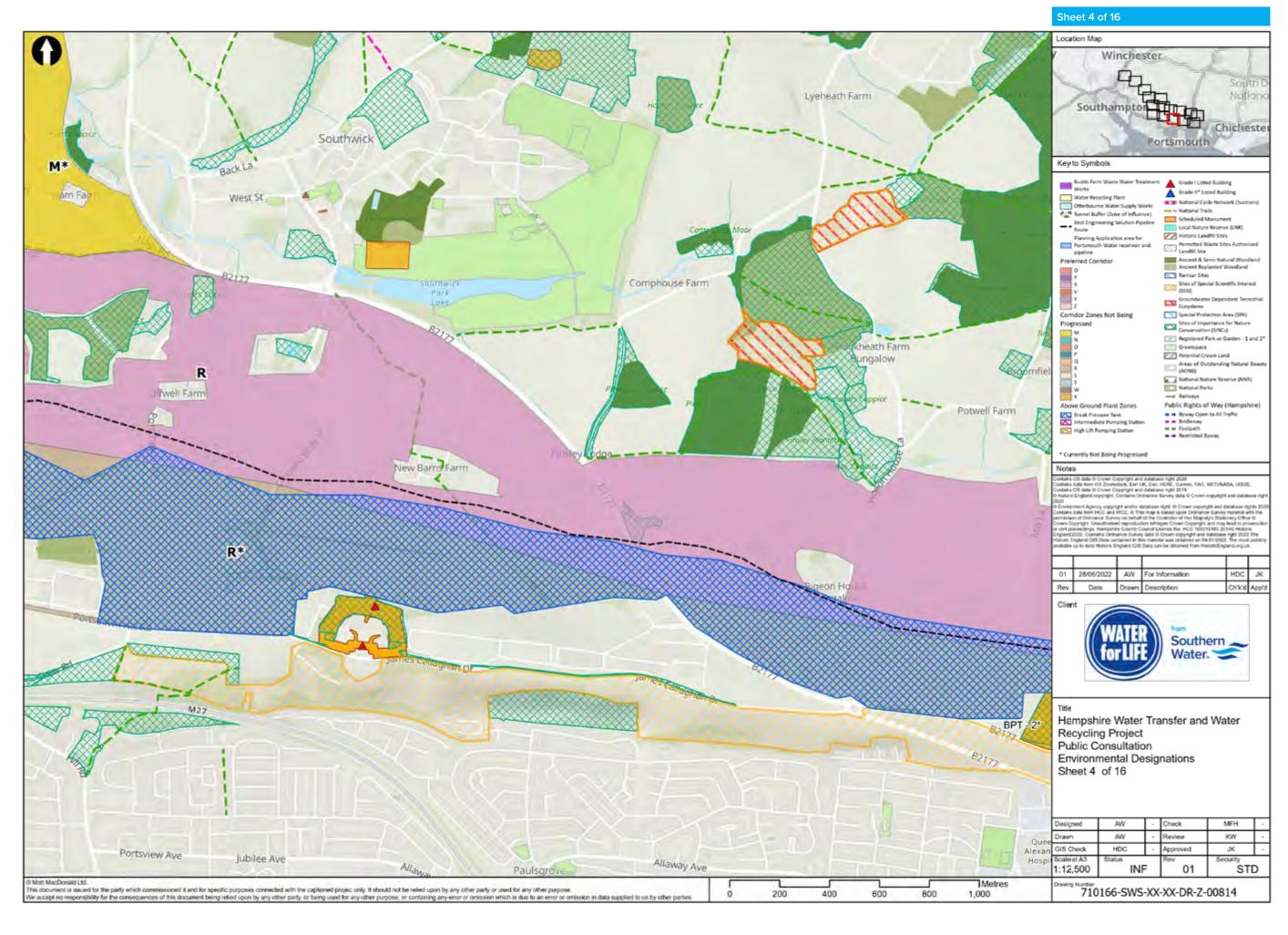


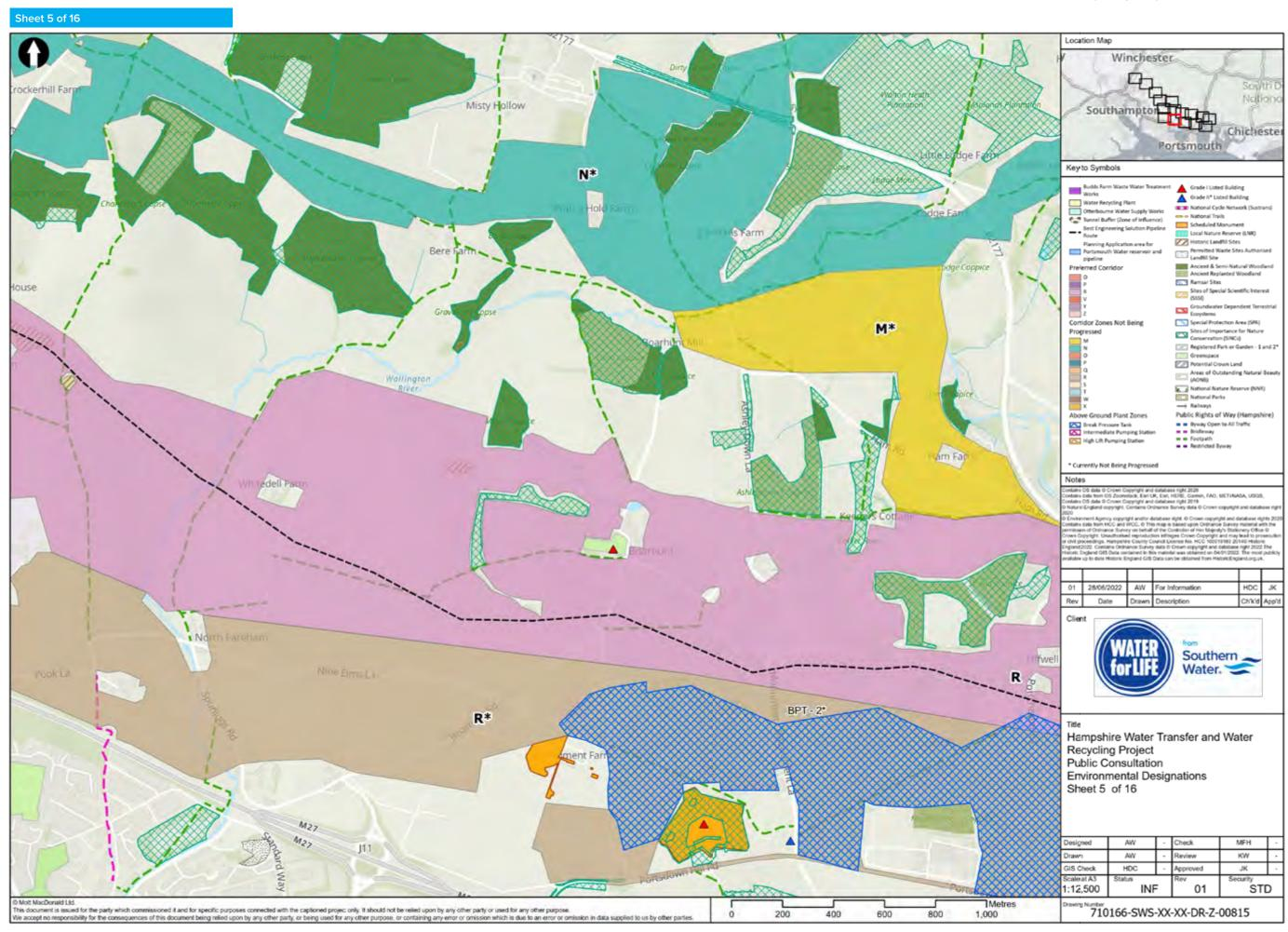


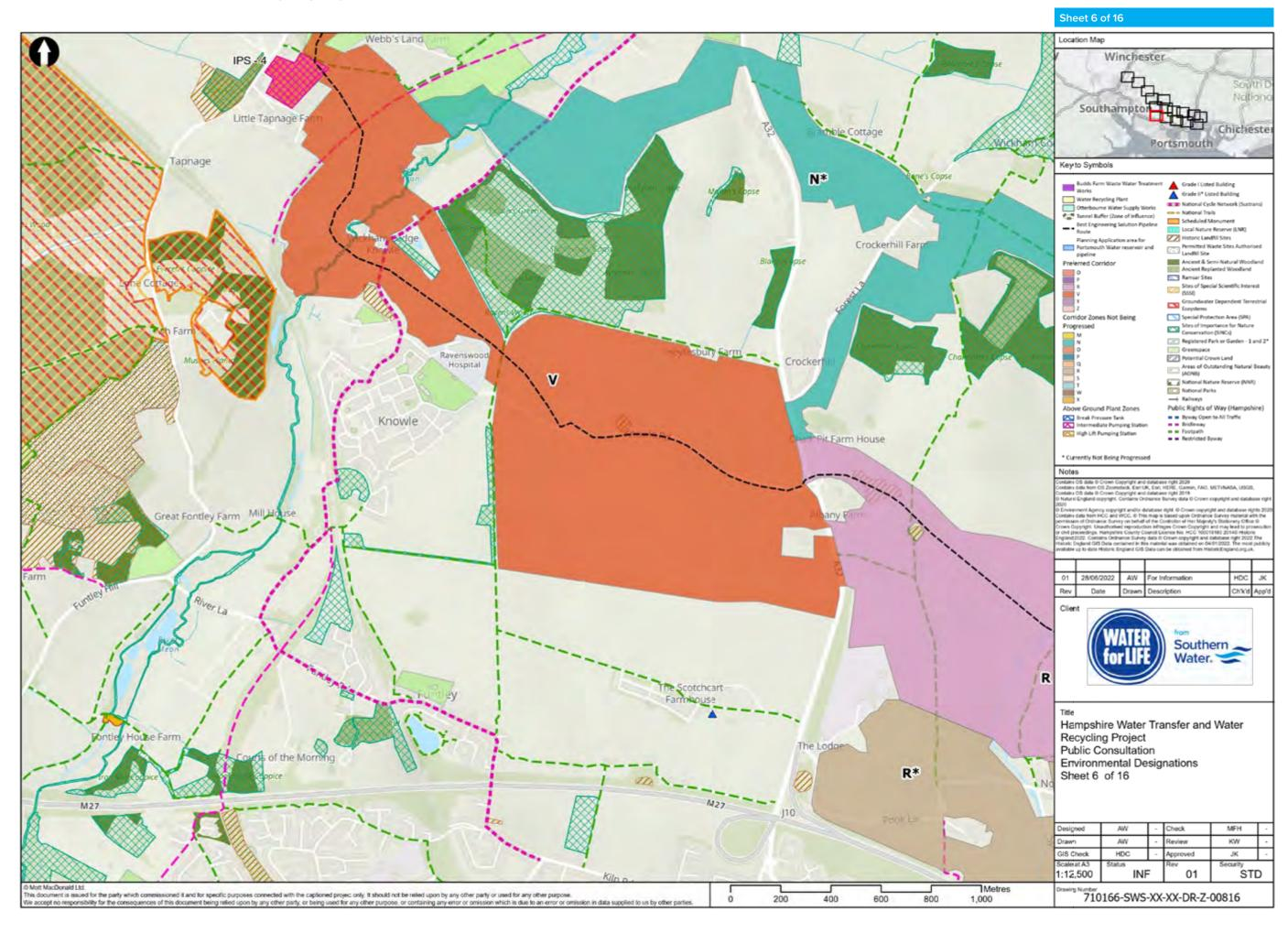


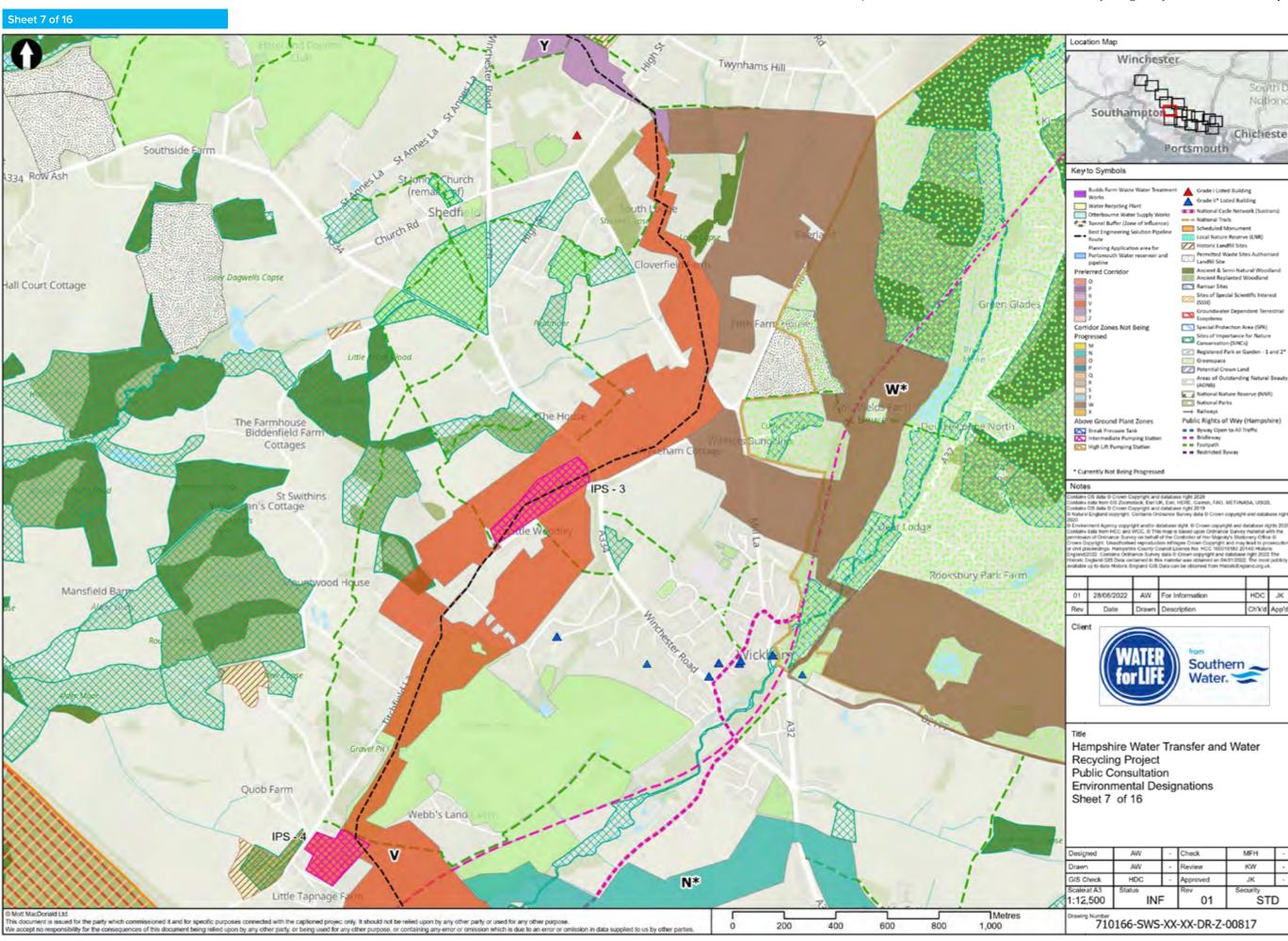


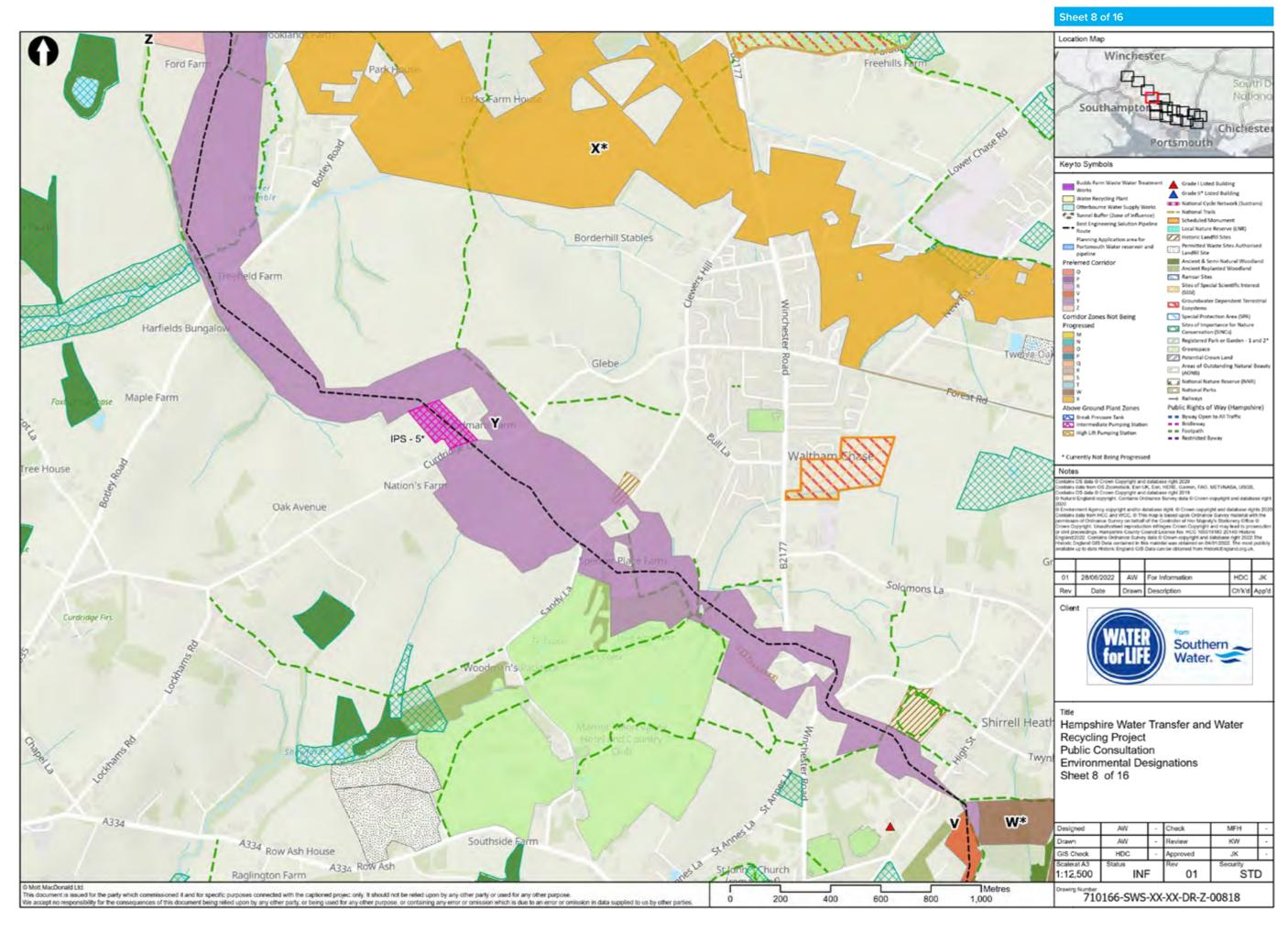


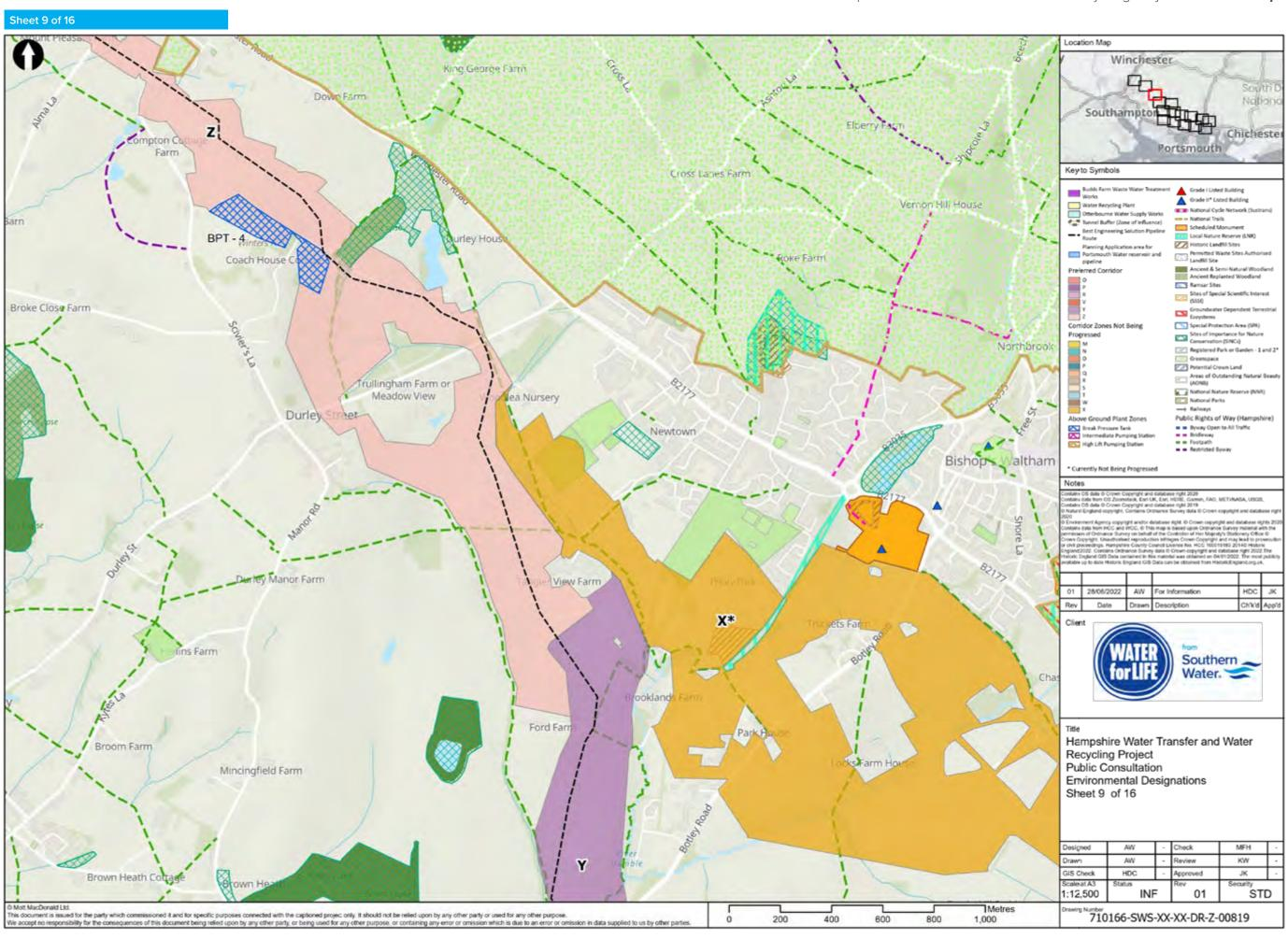


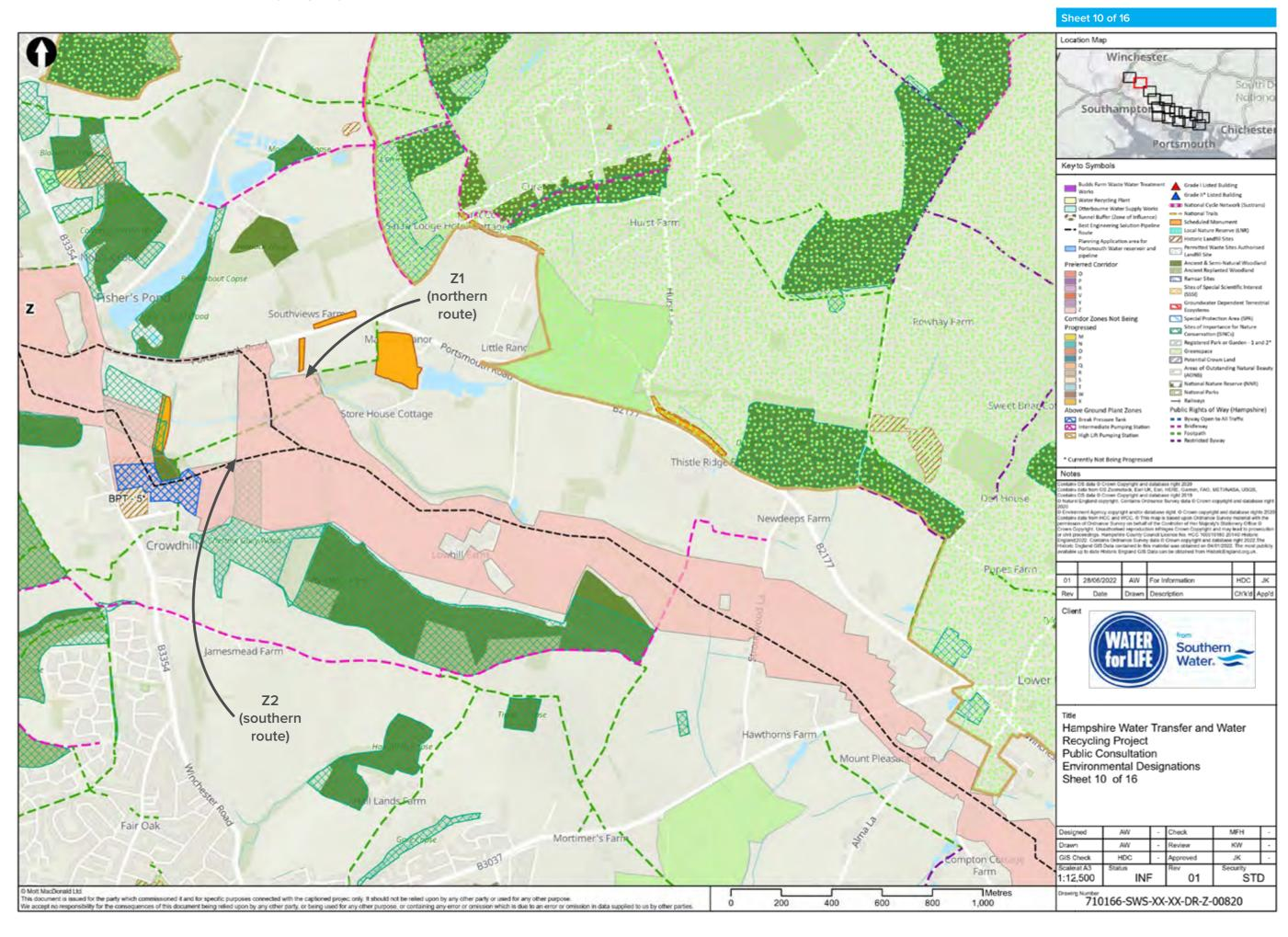












Metres

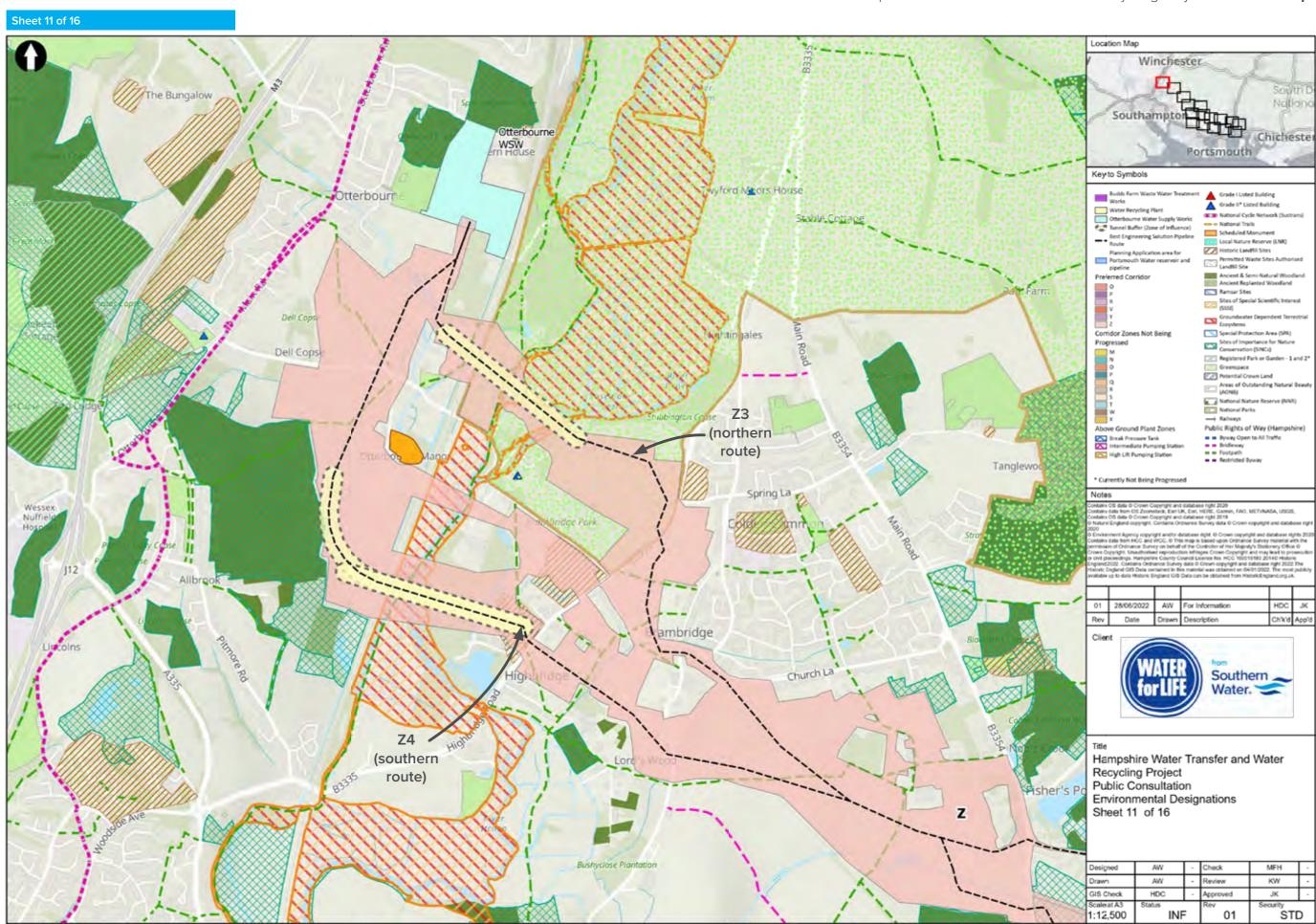
1,000

200

600

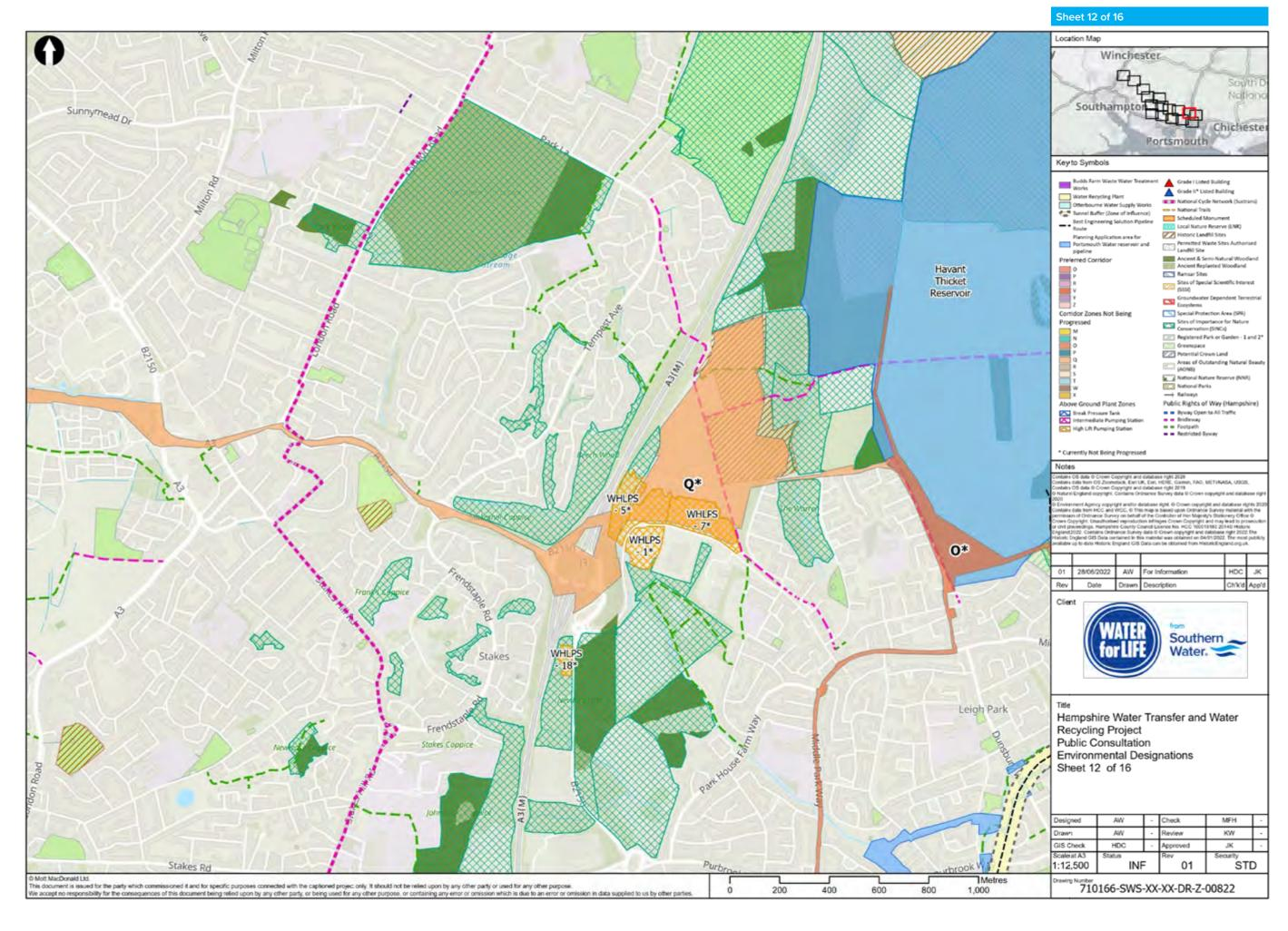
800

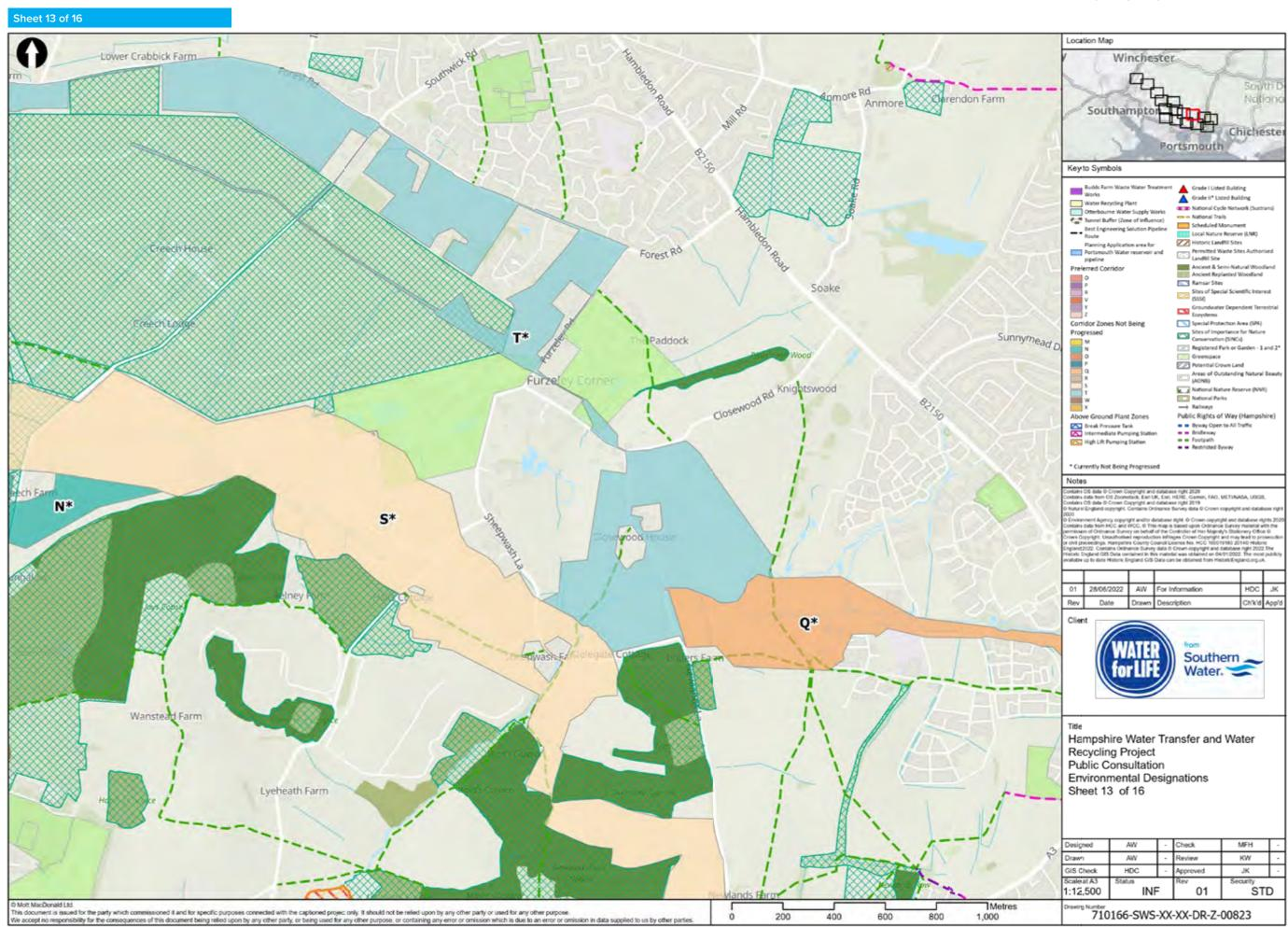
710166-SWS-XX-XX-DR-Z-00821

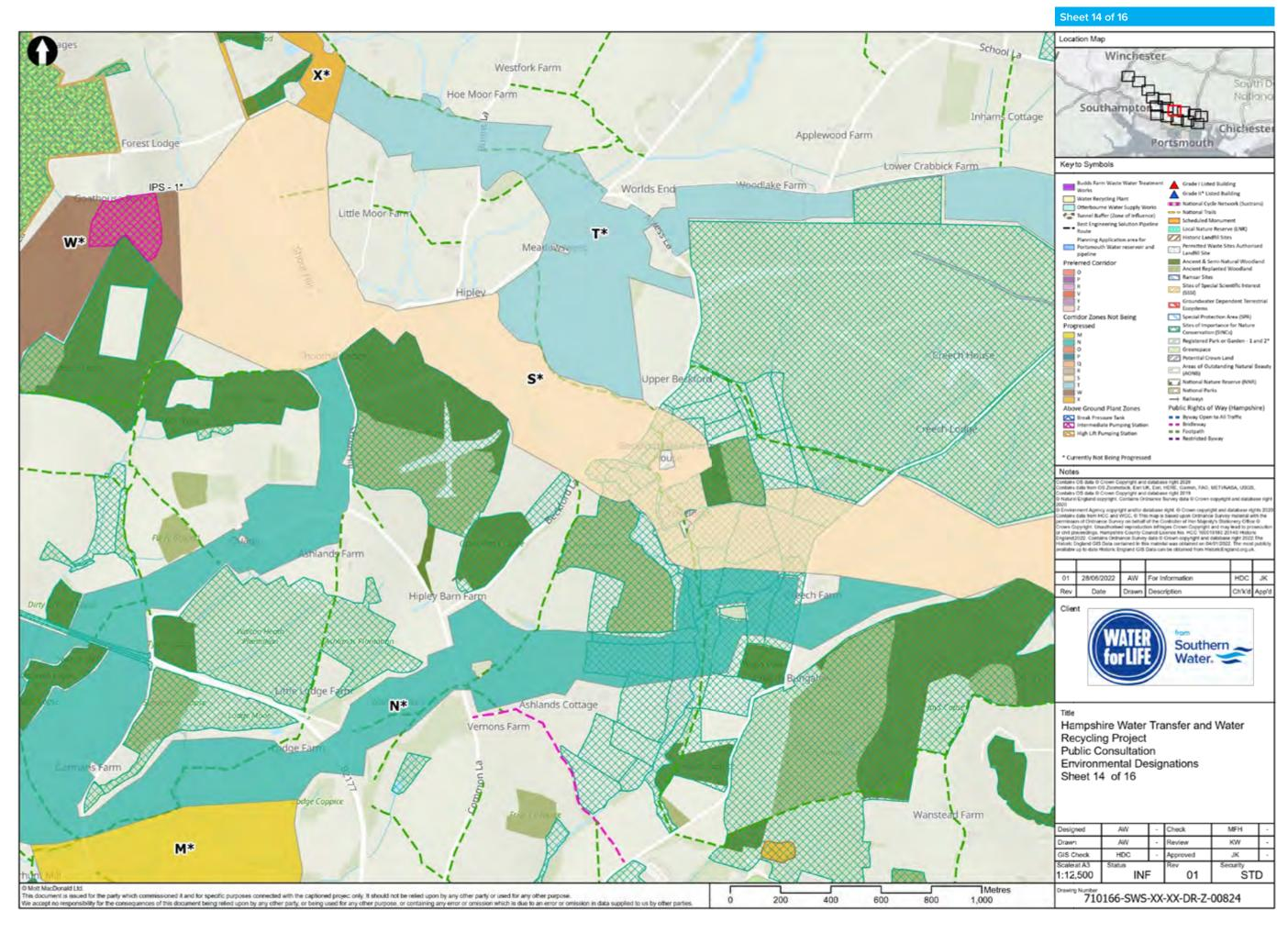


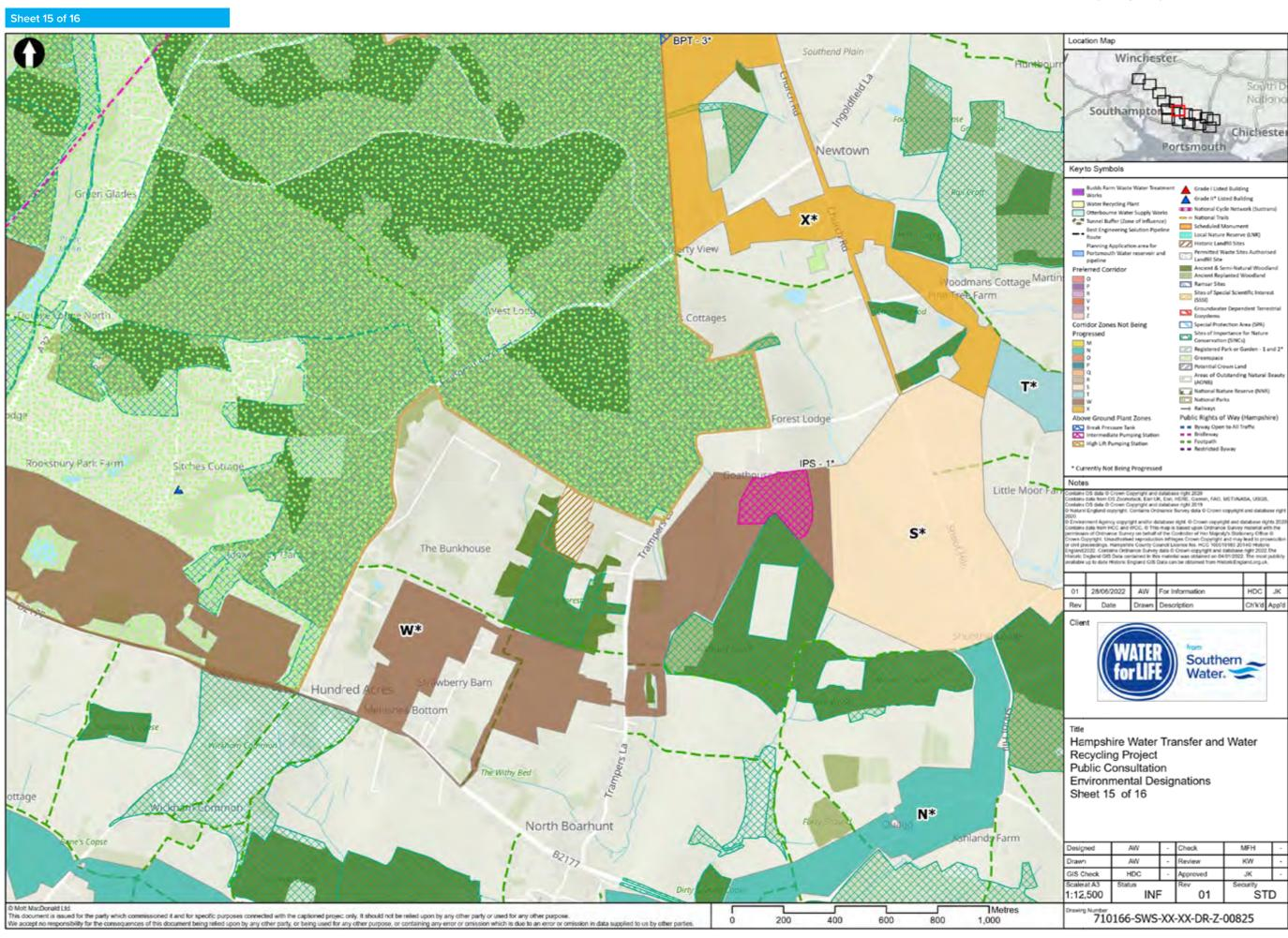
to Most Miscuschala u.m.
This document is issued for the party which commissioned it and for specific purposes connected with the captioned project only. It should not be relied upon by any other party or used for any other purpose.
We accept no responsibility for the consequences of this document being relied upon by any other party, or being used for any other purpose, or containing any error or omission which is due to an error or omission in data supplied to us by other parties.

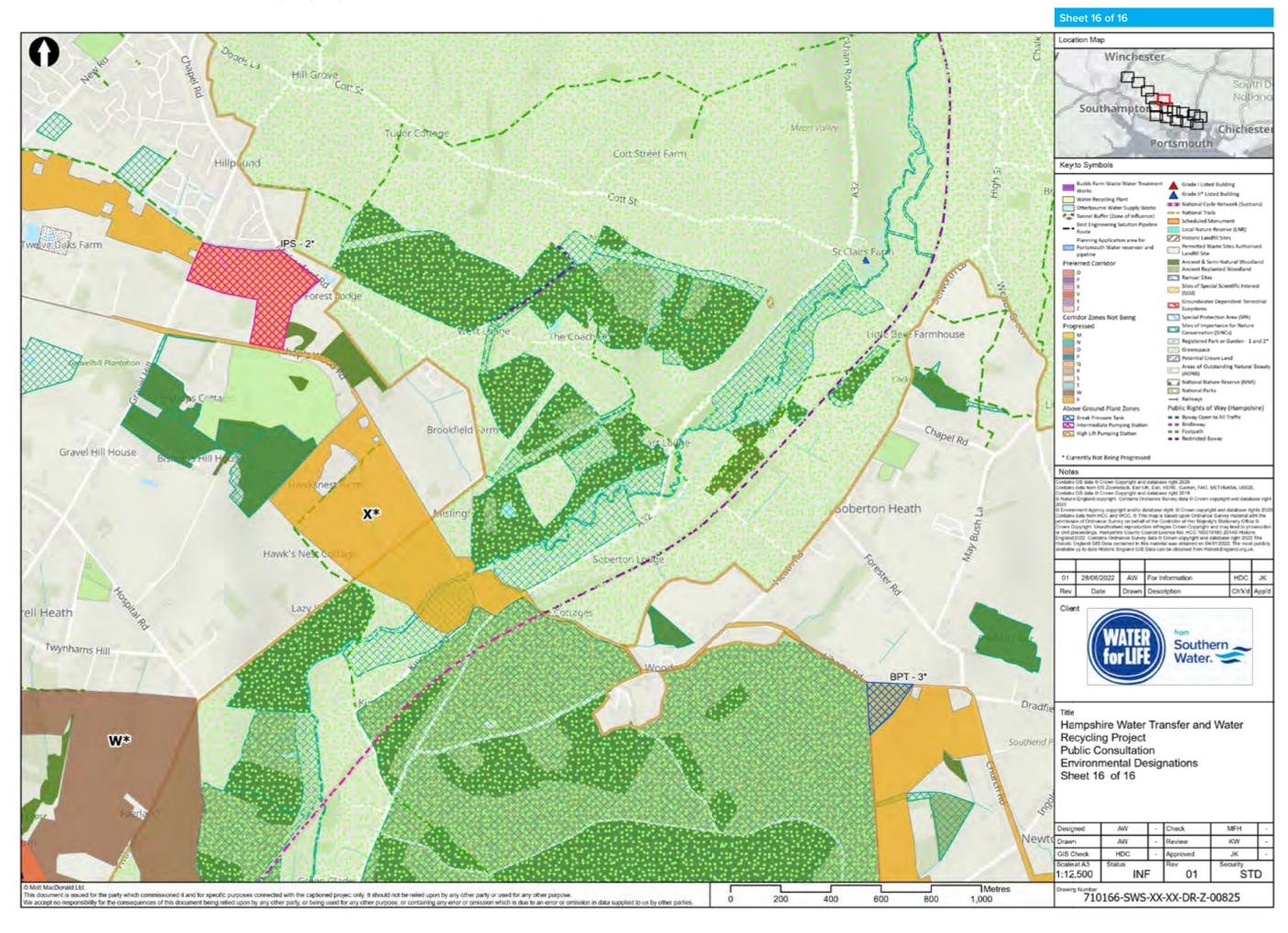








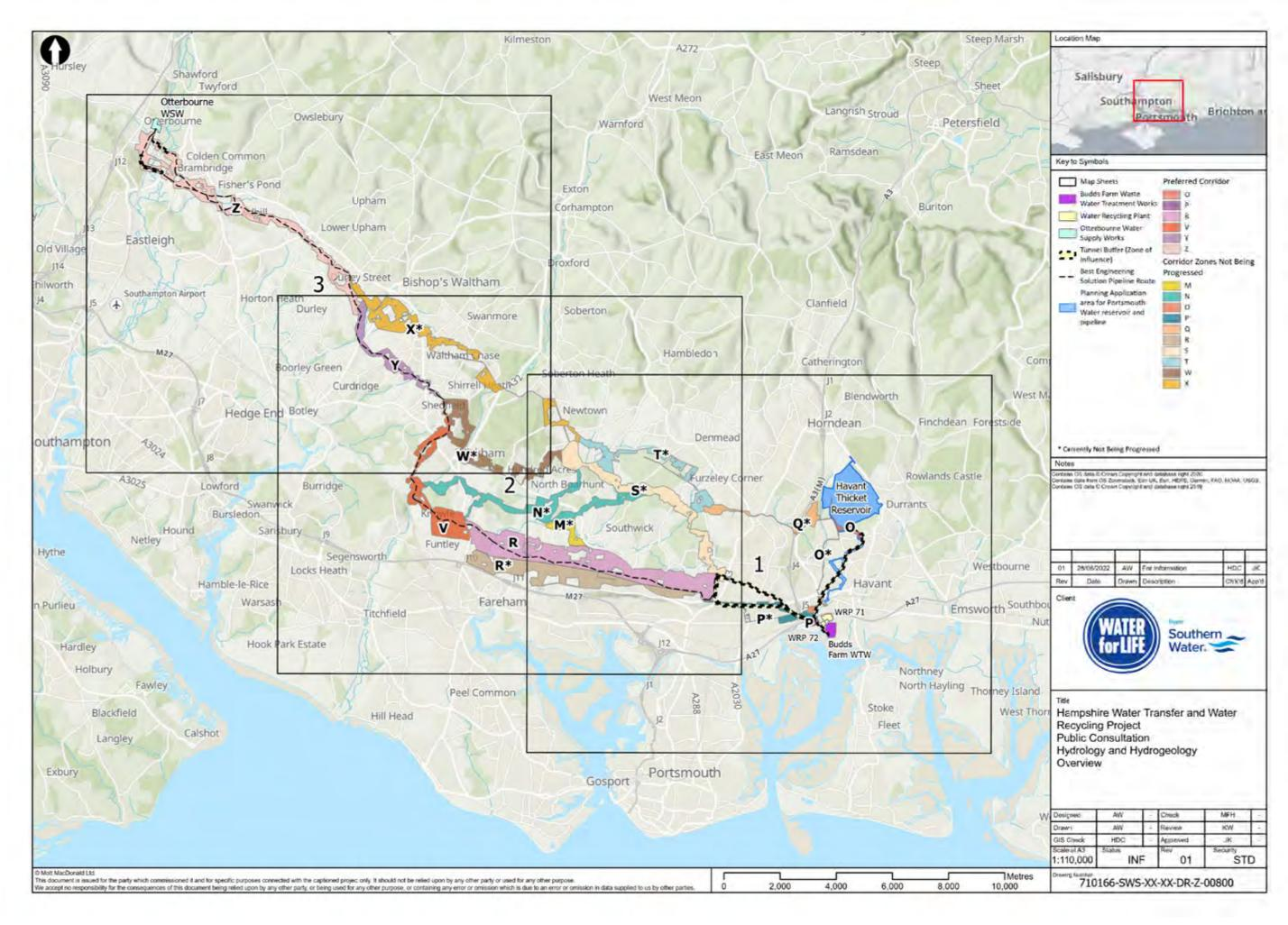




Hydrology and Hydrogeology







Sheet 1 of 3 Location Map Southair Park Portsmouth Key to Symbols Budds Farm Waste Water Treatment Works Preferred Corridor Water Recycling Plant Otterbourne Water Supply Works Tunnel Buffer (Zone of Influence) Best Engineering Corridor Zones Not Being Solution Pipeline Route Progressed Planning Application North Boarhunt area for Portsmouth Water reservoir and Havant Thicket pipeline Reservoir Main River WHLPS - 5* Flood Zone 3 N* Flood Zone 2 Source Protection Zones Zone 1 Zone 1c WHLPS - 1* Zone 2 Above Ground Plant Zones Zone 2c Break Pressure Tank Zone 3 Intermediate Pumping Station * Currently Not Being Progressed Station DOU Notes Contains OS data © Crown Copyright and database right 2020. Contains data from OS Zoomstack, Earl UK, Esri, HERE, Germin, FAO, METINNASA, 1950S, Contains OS data © Crown Copyright and database right 2019. 3 Natural England copyright. Contains Ordnance Survey data © Crown copyright and latabase right 2020. 1 Environment Asserts consistent. BPT - 2* SHLPS 10 M27 28/06/2022 AW For Information HDC JK Drayton Cosham Date Client Budds Farm WTW SHLPS 17 112 M27 Southern Water. Hampshire Water Transfer and Water Recycling Project Public Consultation Hydrology and Hydrogeology Sheet 1 of 3 MFH

Kingston

to Mock Misculporated Ltm.
This document is issued for the party which commissioned it and for specific purposes connected with the captioned project only. It should not be relied upon by any other party or used for any other purpose.
We accept no responsibility for the consequences of this document being reflect upon by any other party, or being used for any other purpose, or containing any error or omission which is due to an error or omission in data supplied to us by other parties

KW

STD

AW

INF

้ 7ี้10166-SWS-XX-XX-DR-Z-00801

01

GIS Check

1:50,000

Metres

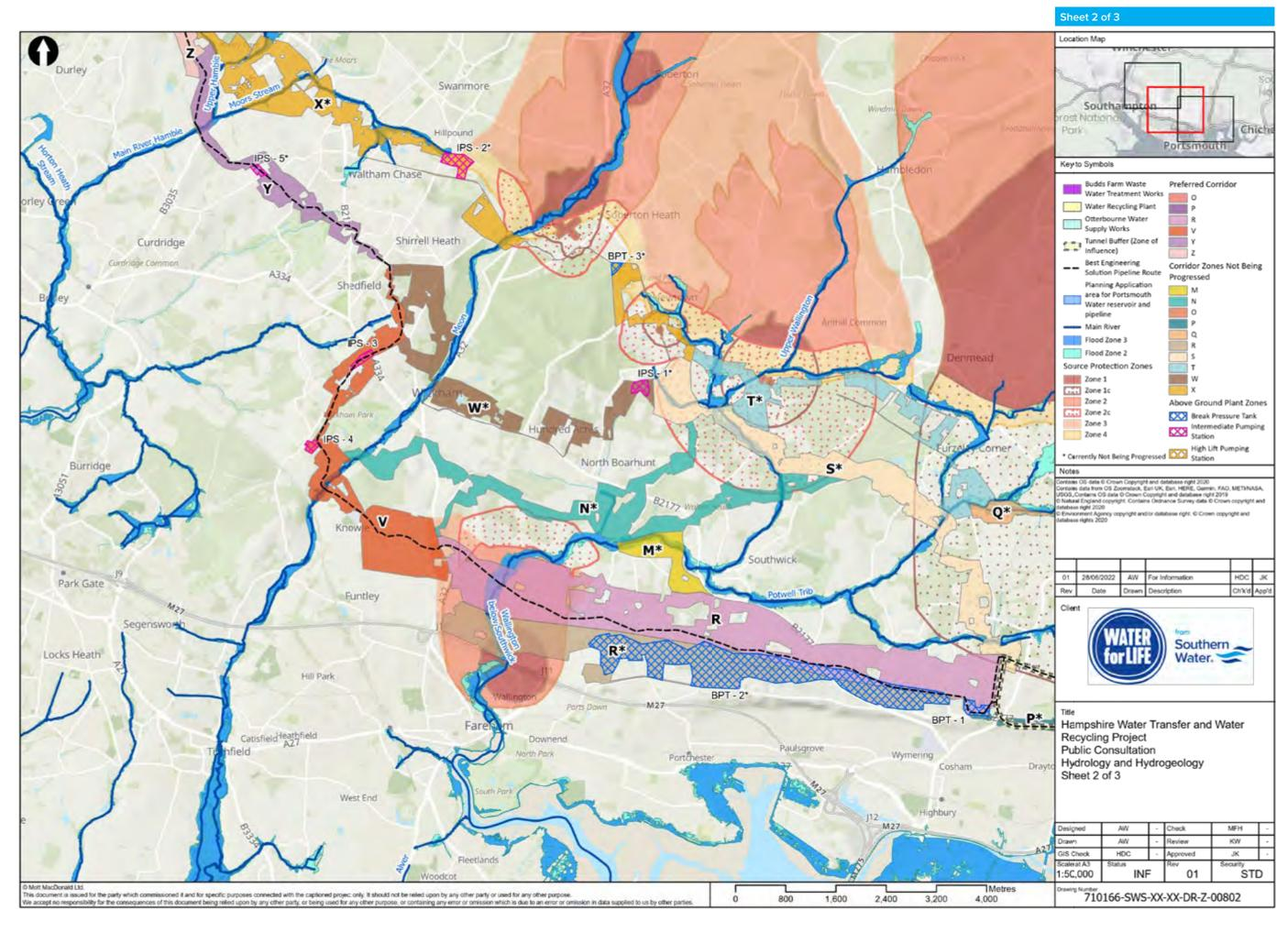
4,000

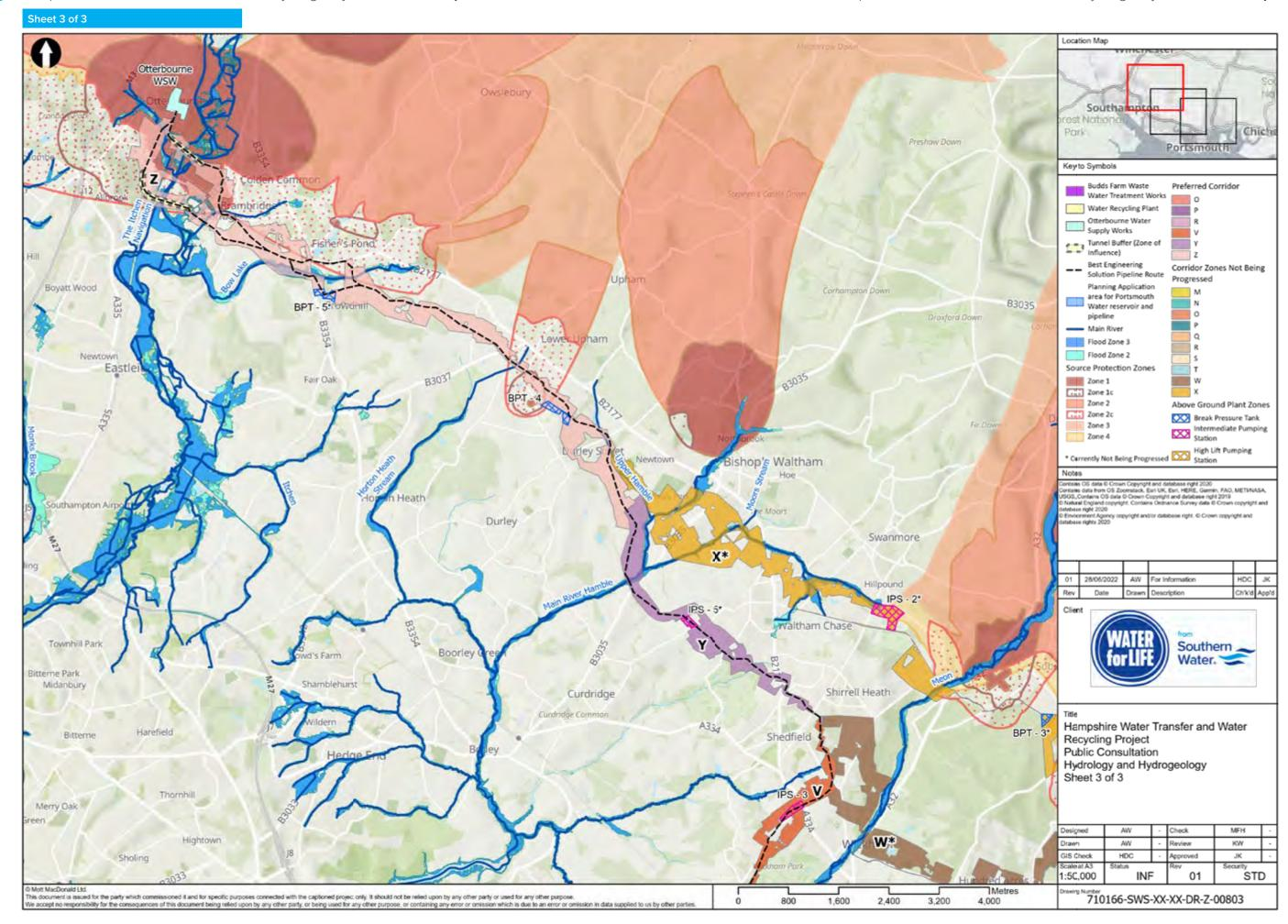
800


1,600

2,400

3,200



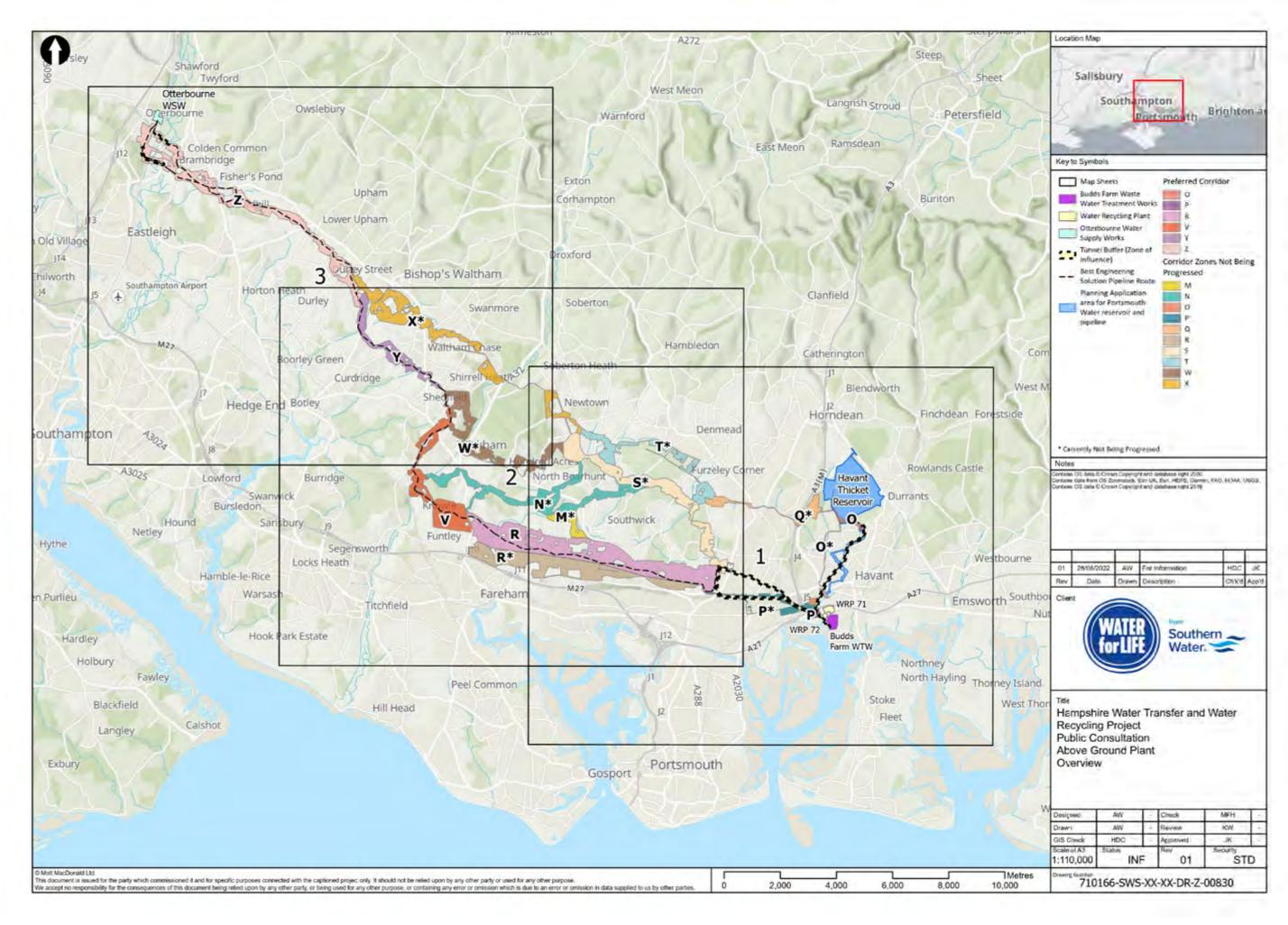


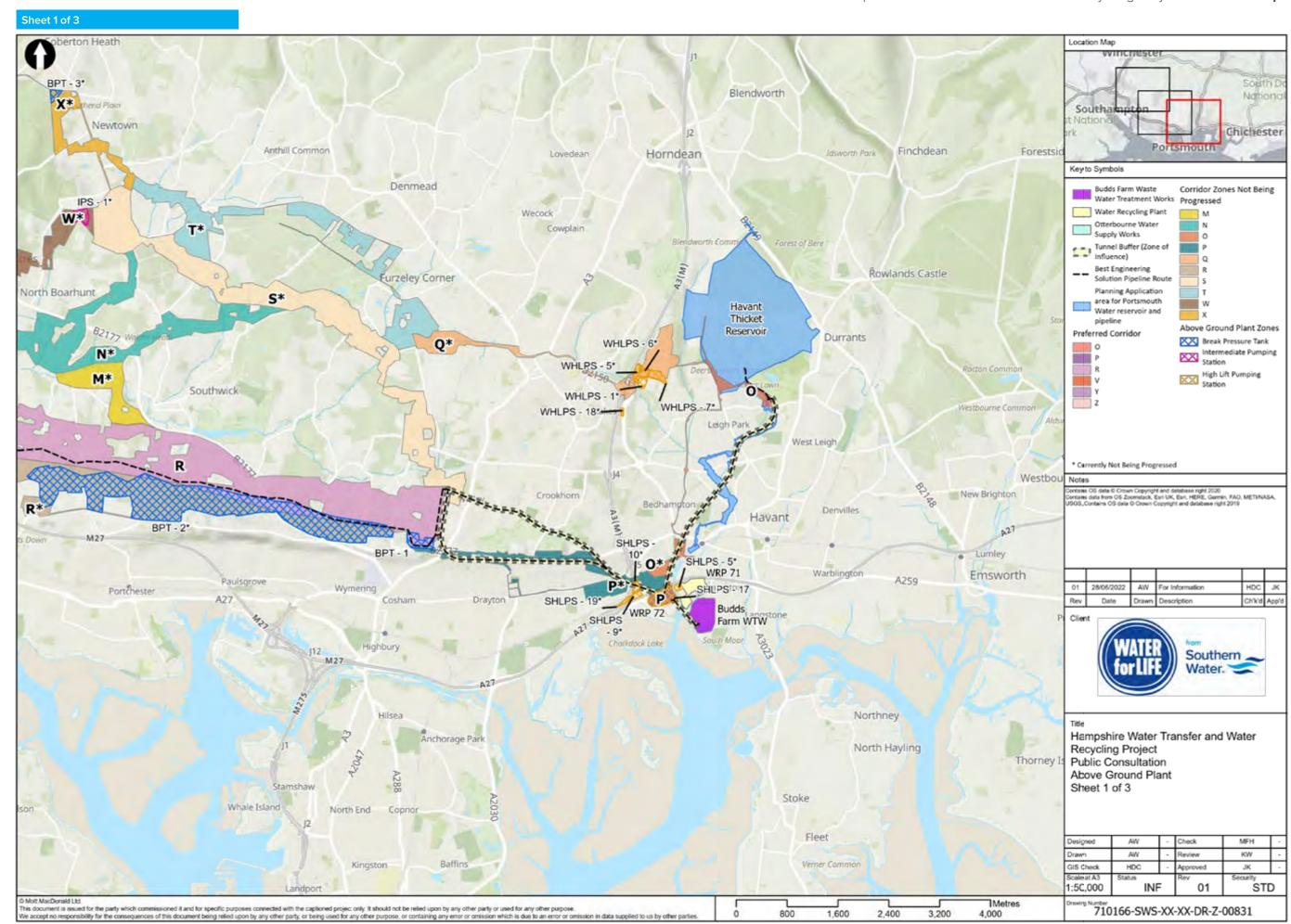


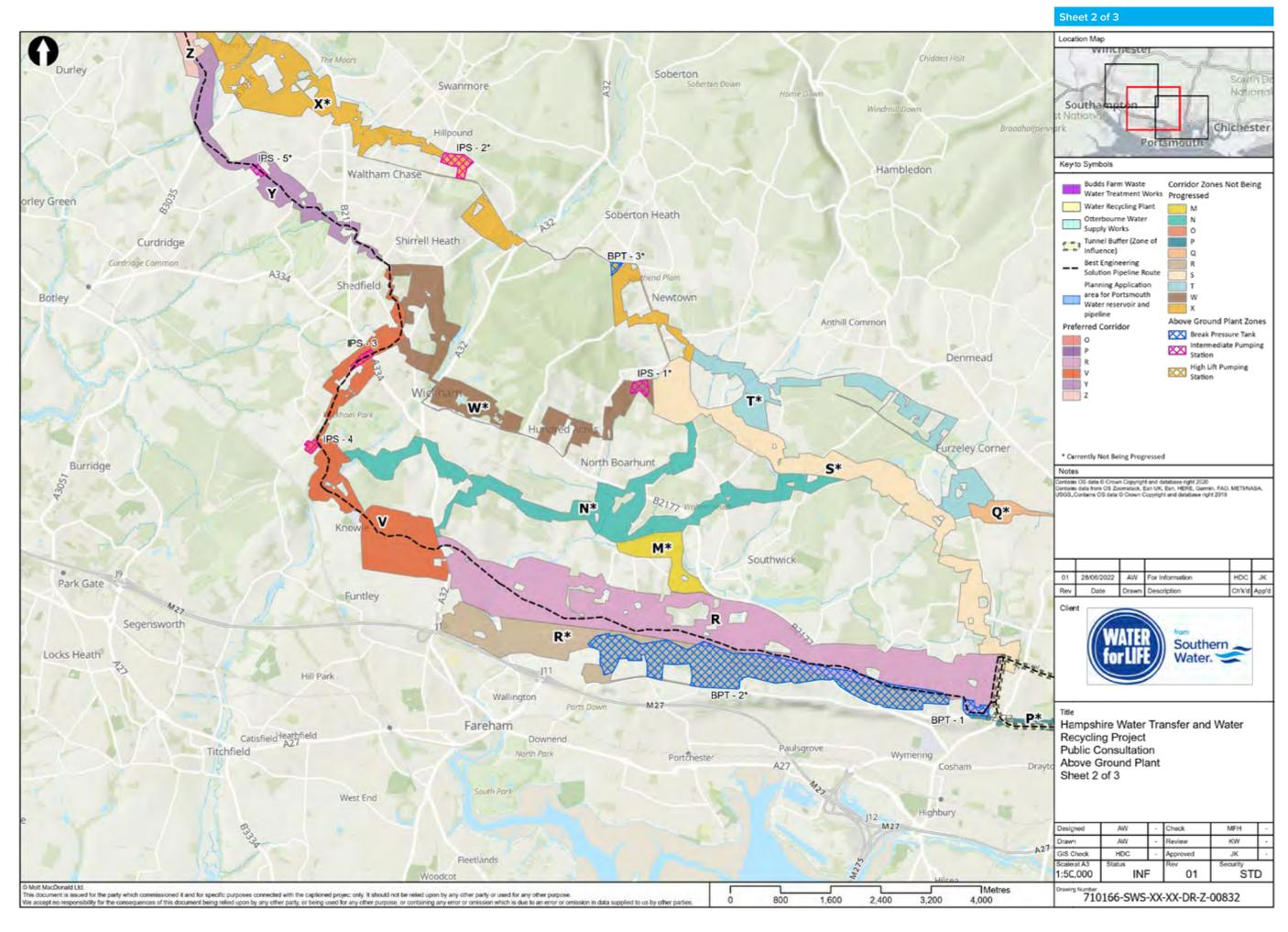
Above ground plant













Sheet 3 of 3 Location Map Milibarrow Down Otterbourne WSW South Owslebury Nationa Chichester Colden Common Budds Farm Waste Corridor Zor Water Treatment Works Progressed Corridor Zones Not Being Stephen's Castle Down Water Recycling Plant Otterbourne Water Supply Works Tunnel Buffer (Zone of Influence) Fisher's Pond Best Engineering Solution Pipeline Route Upham Planning Application Boyatt Wood area for Portsmouth Water reservoir and B3035 pipeline Above Ground Plant Zones Preferred Corridor Break Pressure Tank Lower Upham Intermediate Pumping Station High Lift Pumping Station Eastleigh B3037 Northbrook * Currently Not Being Progressed Bishop's Waltham Horton Heath Southampton Airport Durley Swanmore AW For Information HDC JK IPS - 2* Waltham Chase Townhill Park Southern Dowd's Farm Boorley Green Water. Midanbury Shirrell Heath Curdridge Hampshire Water Transfer and Water A334 Recycling Project Botley Public Consultation Hedge End Above Ground Plant Sheet 3 of 3 Merry Oak AW MFH Hightown KW AW Sholing INF STD 1:50,000 to Most Miscuorated u.e. This document is issued for the party which commissioned it and for specific purposes connected with the captioned project only. It should not be relied upon by any other party or used for any other purpose. We accept no responsibility for the consequences of this document being relied upon by any other party, or being used for any other purpose, or containing any error or omission which is due to an error or omission in data supplied to us by other parties 710166-SWS-XX-XX-DR-Z-00833 800 1,600 2,400 4,000 3,200

